MISSOURI STATE PARKS TRAILS OF MISSOURI STATE PARKS

## Roger Pryor Pioneer Backcountry UPPER CURRENT SECTION-OZARK TRAIL

This trail takes users through hollows, pine and hardwood forests, and open glades that offer views of the river valley below. Along the way, it passes bluffs, waterfalls and clear spring-fed streams. Beginning at the trailhead in Echo Bluff State Park, hikers can either travel north toward Current River State Park or head south toward the community of Round Spring. The trail makes a loop near Round Spring campground, but users can continue south and then east along the Current River for approximately 21 miles, making their way across the rugged landscape of Roger Pryor Pioneer Backcountry. The trail eventually connects to Brushy Creek Trail on the east side of Roger Pryor, bisecting the loop and travelling north toward the Himont Trailhead. Heading east from the Himont Trailhead along the Ozark Trail - Upper Current Section provides a connection to the Ozark Trail - Blair Creek Section. The Laxton Hollow section (2.30 miles) begins to the east of the main trailhead just behind the bulletin board. Laxton Hollow has several mile-long tributary hollows with the trail beginning on the ridgetop, then winding around a side hollow. It descends three-fourths of a mile along a moss covered path before reaching the main hollow and its dry gravel creek bed. The trail then follows Laxton Hollow with tall hickory and mature oak trees along the slopes. At Laxton Spring, beaver have maintained a dam creating a clear, shallow pool of water. From there, the trail crosses Laxton Hollow to join the Ozark Trail - Blair Creek Section. For a more detailed map of this trail, visit Current River State Park or Echo Bluff State Park and pick up a brochure.



## Distance from Trailhead 1: 24.0 Miles

#### Uses:

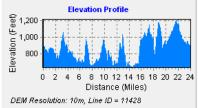
Hiking 🕅 Backpacking 🕅

## Blazes:

Orange Class: Linear Surface Type: Natural Trail Rating: Rugged Estimated Hiking Time: 24 Hours, 2 Minutes Trailhead & GPS Location: 1) 37.30437, -91.40384

2) 37.30958, -91.24493

### **Upper Current Section-Ozark Trail**



## You may experience:

2) Natural Surface-dirt/mud/gravel, shifting rock, slippery surface, etc.

- 3) Rocks, roots and/or downed vegetation on trail
- 4) Low-hanging vegetation
- 6) Wood or stone steps
- 7) Steep grades and inclines more than 10%
- 8) Bluffs or drop-offs next to trail
- 10) Water/stream crossings without bridges

# TRAILS OF MISSOURI STATE PARKS

	RED ORANGE YELLOW GREEN BLUE BROWN WHITE CONNECTOR SHARED TREAD
000 	NATURAL GRAVEL PAVED WATER BOARDWALK

#### Slippery conditions and/or downed vegetation

2 Natural surface: dirt, mud, gravel, shifting rocks, slippery surface, etc.

3 Rocks, roots and/or downed vegetation on trail

- 4 Low-hanging vegetation **6** Physically challenging
- obstacles • Wood or stone steps

• Steep grades and inclines over 10%

Bluffs or drop-offs next to trail

Bridges and/or structural crossings

• Water/stream crossings without bridges

Occasional water over trail

- Provide the second s
- Emergency response signs
- Narrow passages

Baised or protruding obstacles

• Electric fence crossings Bison/elk

 Rapidly changing weather conditions

Motorized boat traffic

Unexpected waves

Changing water levels

Surface or submerged objects

#### TRAIL BLAZE COLORS & SURFACE TYPES

The maps on this website indicate the blaze colors for each trail. If more than one trail shares tread, that portion of the trail is identified by more than one color. The surface type of a trail is indicated on the maps generated by this website by a pattern overlapping the blaze color of the trail.

**TRAIL TYPE –** Loop, Multi-loop, One Way, System or Multi-section A loop trail is one that will return you to the trailhead. Multi-loop trails offer two or more separate loops, ex. a trail having a north and south loop. A **one-way** trail takes you from the trailhead to the farthest point on the trail and you will have to retrace your steps to return to the trailhead. If you plan to return to your starting point on a one-way trail, you will have to double the distance to calculate your estimated mileage and/or hiking time.

A trail system is a series of interconnected trails that allow you to chose your own route.

A Multi-section trail offers two or more separate sections, ex. Katy Trail State Park, and distances are shown both for the entire trail and the sections.

#### YOU MAY EXPERIENCE

These conditions are all things you may encounter while on a Missouri state parks trail. Trailhead signs at the start of each trail also indicate which conditions exist on that trail.

#### ESTIMATED HIKING TIME

The estimated hiking time was determined by considering the average user's speed and the conditions that might be experienced on a specific trail. Your speed may be slower or faster than the time listed.

#### **GPS COORDINATES**

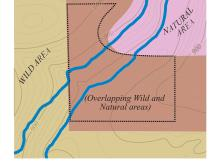
There are several methods of communicating GPS coordinates. Most GPS units will convert from one coordinate system to another. If you require a different coordinate system for your unit, visit dnr.mo.gov/gisutils/ to convert the coordinates shown on this map to another version.

#### NATURAL AREAS / WILD AREAS

Natural areas are identified in pink. Natural areas are recognized as the best remaining examples known of Missouri's original natural environments. These natural areas are managed and protected for their

22,000 acres.

Wild areas are identified in brown. The Missouri Wild Area System is made up of large tracts of land set aside as wilderness, which make the perfect setting for hiking and

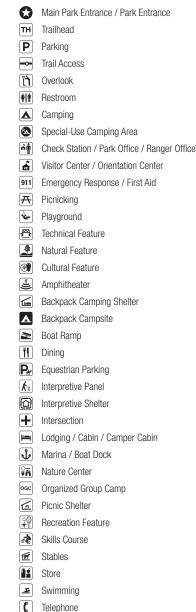


backpacking. A wild area must be 1,000 or more acres in size, show little impact from humans, and possess outstanding opportunities for solitude. They are strictly protected for their wilderness benefits as well as for their use for environmental education and scientific study.

## **TRAIL USE**

- Hiking Trail
- 1 Backpacking Trail
- 50 Mountain Biking Trail
- \* Equestrian Trail
- Ŀ Accessible
- 50 Hardened-Surface Bicycling Trail
- ž Paddling Trail
- ~ Off-Road Vehicle (ORV) Trail
- -Motorized Boating Trail
- Wagon Suitable Trail
- $\overline{k}$ Interpretive Trail
- **غ**۲ Fitness Trail
- (¥) Interpretive Water Trail
- Wildlife Viewing Trail Ä

## POINTS OF INTEREST



- $[\Box]$ Water Fountain
- Water Access

scientific, educational and historical values. Missouri state parks have 38 designated natural areas, encompassing almost