S. IL LILE GOPY

Form 10-300 (July 1969)

UNITED STATES DEPARTMENT OF THE INTERIOR NATIONAL PARK SERVICE

NATIONAL REGISTER OF HISTORIC PLACES INVENTORY - NOMINATION FORM

JAKE.	
Missouri	
COUNTY:	
Johnson	
FOR NPS USE ONL	Y
ENTRY NUMBER	DATE

(Type all entries - complete applicable sections) 1. NAME COMMON: Old Johnson County Courthouse Johnson County Courthouse 2. LOCATION STREET AND NUMBER: Old Public Square CITY OR TOWN: Warrensburg STATE COUNTY: CODE CODE 24 101 Missouri 64093 Johnson 3. CLASSIFICATION CATEGORY **ACCESSIBLE** OWNERSHIP STATUS TO THE PUBLIC (Check One) Z Yes: Public X Building Public Acquisition: Occupied X Restricted O In Process ☐ Site X Private Unoccupied ■ Structure Unrestricted Being Considered Both Dbject (X) Preservation work [No in progress PRESENT USE (Check One or More as Appropriate) [Agricultural Government Park Comments Transportation Commercial Industria! Private Residence C Other (Specify) Military 📆 Educationai Religious [] Entertainment X Museum Scientific OWNER OF PROPERTY Z OWNER'S NAME: Johnson County Historical Society, Inc. L!J street and Number: c/o Dr. A. L. Stevenson, President W 200 South College Avenue CITY OR TOWN STATE: CODE 5 64093 24 Warrensburg Missouri 5. LOCATION OF LEGAL DESCRIPTION ICOURTHOUSE, REGISTRY OF DEEDS, ETC: Office of the Recorder of Deeds, Johnson County Courthouse STREET AND NUMBER: CITY OR TOWN: STATE CODE Missouri 64093 24 Warrensburg 6. REPRESENTATION IN EXISTING SURVEYS TITLE OF SURVEY: ENTRY NUMBER Missouri Historic Sites Catalogue FOR NPS USE DATE OF SURVEY: 1963
DEPOSITORY FOR SURVEY RECORDS: Federal X State County Local State Historical Society of Missouri STREET AND NUMBER: 0217 Corner, Hitt and Lowry streets STATE CITY OR TOWN: CODE DATE Columbia Missouri 65201 24

Form 10-300c (July 1969)

UNITED STATES DEPARTMENT OF THE INTERIOR NATIONAL PARK SERVICE

NATIONAL REGISTER OF HISTORIC PLACES

INVENTORY - HOMENATION FORM

(Continuation Sheet)

STATE	
Missouri	
COUNTY	
Johnson	
FOR NPS USE ONLY	′
ENTRY NUMBER	DATE

(Number all entries)

6.

OLD JOHNSON COUNTY COURTHOUSE

Missouri State Historical Survey

(state)

1969

Missouri State Park Board

P.O. Box 176

1204 Jefferson Building

Jefferson City, Missouri 65101

Code: 24

7. DESCRIPTION								
				(Chec	k One)			
CONDITION	☐ Excellent	[] Sood	🔀 Foir	☐ Dete	riorated	Ruins	Unexposed	
		(Check On	1e)			(Che	ck One)	
	汉 Alter	ed	Unaltered			Moved	▼ Original Site	
DESCRIBE THE PE	RESENT AND ORL	GINEAL CILLEGE	min Priver	43054	24465			

GENERAL DESCRIPTION

The Old Johnson County Courthouse in Warrensburg, Missouri, is a square plan, two story brick structure in the Federal style. The building was commissioned in 1838, completed in 1841, and is in the process of being restored to its early form, having been altered since the original construction.

EXTERIOR

The exterior brick walls have been covered with stucco which will be removed during the current restoration. The foundation is of locally quarried limestone. Doorways are centered at the first floor level of the north, east, and south walls. Each first floor door is flanked by one equidistant window to either side. Three evenly spaced windows repeat the same pattern on the second floor. The doorways are round arched, and the double doors have 20 raised center panels on both exterior and interior. The jambs and arch heads are also raised paneled. A fanlight window is between the doorhead and line of the arch itself in the one remaining original (north) door. This doorway arch also has an original wooden keystone cap on the interior and evidence of a brick keystone cap on the exterior. The south and east doors have not yet been restored to this original form. The first floor windows are double hung sash with 12 over 12 lights. The second floor windows are 3 over 8 lights. All of the windows have simple limestone sills and lintels.

The simple roof cornice is a restrained example in the classical tradition. The roof is hipped and framed to receive a cupola or bell tower which was never built. The present roofing material is wood shingle. Four rebuilt chimney stacks conforming to the original style, are located at each corner of the roof.

INTERIOR

First Floor

The first floor is one large open room, the west half of which is elevated 1 foot above the balance of the floor. This half contains the judge's bench with space for the clerk and witnesses. A column in the center of the room is 13' 4½" high and supports the second floor wood framing. Fireplace openings are in the northeast and southeast corners of the room, which were closed at one time and stripped of their mantels. These fireplaces are being restored to their original appearance. The lower floor level is paved in 8" square brick, while the raised portion is of native burr oak. The judge's bench has been recreated using as evidence mortise holes in the original joists, and a similar original bench at Keytesville, Missouri, still in active use. A stairway in the southwest corner has also been reconstructed of handmade solid walnut with oak treads. Restoration was determined by lines in the original

Form 10-300a (July 1969)

UNITED STATES DEPARTMENT OF THE INTERIOR NATIONAL PARK SERVICE

NATIONAL REGISTER OF HISTORIC PLACES INVENTORY - HOMBIATION FORM

(Con	tin	uation	Shee	(t)
(00.4		44.011	Or to	٠,

STATE	
Missouri	
COUNTY	
Johnson	
FOR NPS USE ON	L.Y
ENTRY NUMBER	DATE
 	T

(Number all entries)

7.

OLD JOHNSON COUNTY COURTHOUSE

plaster and an opening in the second floor which had been boarded over. This quarter-turn stairway with landing, gives access to the second floor.

Second Floor

The second floor ceiling is 10' 2½' high. This floor is divided into one large and two smaller rooms. The greater space served the clerk's office while the smaller rooms were used for grand and petty jury activities. Small fireplace openings at each of the corners of the walls of this floor have recently been reopened. (see photograph) The partition between the grand and petty jury rooms was at one time moved north to make the rooms of equal size, and has not yet been restored to its original position. (The floor plan shows the original and projected restored form.) All interior trim is of walnut. The framing and flooring are of tongue and groove native, burr oak.

ALTERATIONS

Early in 1867 the interior stair was removed and a new exterior stair was erected on the south exterior wall. To provide access to the second floor from the second floor stair landing, the second floor center window on this exterior wall was changed to a doorway with French doors, 10 lights in each frame, and surmounted by a four light transom. While the interior stair has been restored, this door remains. After the Civil War, the exterior brick walls were stuccoed.

Surviving original material is in good condition and walls and framing are sound. Restoration is in progress.

This summary description of the physical appearance of the building is based on data included in the field report by architectural consultant, Kenneth E. Coombs, A.I.A., June, 1969. The report was contracted by the Missouri State Park Board and is filed at its central office, P.O. Box 176, 1204 Jefferson Building, Jefferson City, Missouri 65101.

PERIOD (Check One of More as	Appropriate)		
Pre-Columbian!	☐ 16th Century	☐ 18th Century	20th Century
☐ 15th Century	☐ 17th Century	[X] 19th Century	
SPECIFIC DATE(S) (Il Applicat	de and Known) planni	ng and construction	on 1838-1841
REAS OF SIGNIFICANCE (Ch	 		
Abor iginal	Education	M Political	Urban Planning
Prehistoric	Engineering	Religion/Phi-	Other (Specity)
☐ Historic	☐ Industry	losophy	
☐ Agriculture	☐ Invention	Science	
X Architecture	Landscape	Sculpture	
Art	Architecture	Social/Human-	
Commerce	Literature	itorian	
Communications	Military	☐ Theater	
□ Conservation	Music	☐ Transportation	

STATEMENT OF SIGNIFICANCE

The Old Johnson County Courthouse, under design and construction 1838-1841, has primary significance as one of the few surviving second quarter, nineteenth century, Federal style courthouses in Missouri. This significance is greatly enhanced by the fact that a high proportion of the original material is extant and the building is being restored. The courthouse has further significance as the scene of the somewhat unusual trial of Eurden vs. Hornsby which occurred in 1869-1870.

Numerous early county courthouses in Missouri, along with valuable county historical records, were destroyed by fire in the mid to late 1800's and were replaced by larger buildings of eclectic revival design. Such losses, although lamentable, enhance the value of the surviving examples.

The construction site for this building was chosen in 1836 by three commissioners, one of whom was Daniel Morgan Boone, son of Daniel Boone. Harvey Dyer, who was commissioned to supervise construction of the building, presented plans for the courthouse to the county court on November 17, 1838. The building specifications called for a structure of 44 by 36 feet, two stories, with foundation walls three feet thick and 18 inches above the ground, brick walls, four fireplaces, three entrance doorways, and glass windows. In January 1839 the judges ordered some alterations to the plans and cut the overall dimensions of the building to 36 by 36 feet. Additional changes were ordered the following July. The estimated cost of the building was \$2,500, but the actual cost has been determined at \$3,533.33. (Roy M. Stubbs, "Historical Sketch of Johnson County's Old Courthouse," 1967.)

The incident which resulted in the Burden vs. Hornsby trials of 1869-70 occurred when Charles Burden's favorite hound dog, Old Drum, was shot by a neighbor, Leonidas Hornsby, who accused the dog of sheep killing. Burden sued for damages, but each man was determined to win and the case was appealed several times. The

.

Form 10-309a (July 1969)

UNITED STATES DEPARTMENT OF THE INTERIOR NATIONAL PARK SERVICE

NATIONAL REGISTER OF HISTORIC PLACES INVENTORY - NOMINATION FORM

STATE	
Missouri	
COUNTY	
Johnson	
FOR NPS USE ON	LY
ENTRY NUMBER	DATE

(Continuation Sheet)

(Number all entries)

OLD JOHNSON COUNTY COURTHOUSE

case was tried before the Johnson County Court of Common Pleas at the Johnson County Courthouse in September, 1870. George Graham Vest, (later Senator from Missouri) spoke for Burden and delivered his classic speech called "A Tribute to a Dog." He said, "The one absolutely unselfish friend that a man can have in this selfish world, the one that never deserts him, the one that never proves ungrateful or treacherous, is his dog." His speech touched a common bond between all dog lovers and the jury awarded Burden \$25 for damages. (Walter L. Chaney, "The True Story of 'Old Drum,'" Missouri Historical Review, 19:319-324, January, 1925.)

In 1878, public use of the courthouse was terminated and plans were begun for a new one. The old building was sold at a sheriff's sale in 1878 to the German Evangelical Church. In later years, the building was remodeled and used as a private residence. In 1965, the Johnson County Historical Society acquired the building and is now in the process of restoring it to its original appearance. ("Historic Sites in Johnson County," The Bulletin of Johnson County Historical Society, April, 1958, p. 2, col. 1.)

Form 10-300a (July 1969)

UNITED STATES DEPARTMENT OF THE INTERIOR NATIONAL PARK SERVICE

NATIONAL REGISTER OF HISTORIC PLACES

INVENTORY - NOMBLATION FORM

(Continuation	Sheet)	

STATE	
<u>Missouri</u>	
COUNTY	
<u> Johnson</u>	
FOR NPS USE ON	LY
ENTRY NUMBER	DATE

(Number all entries)

9.

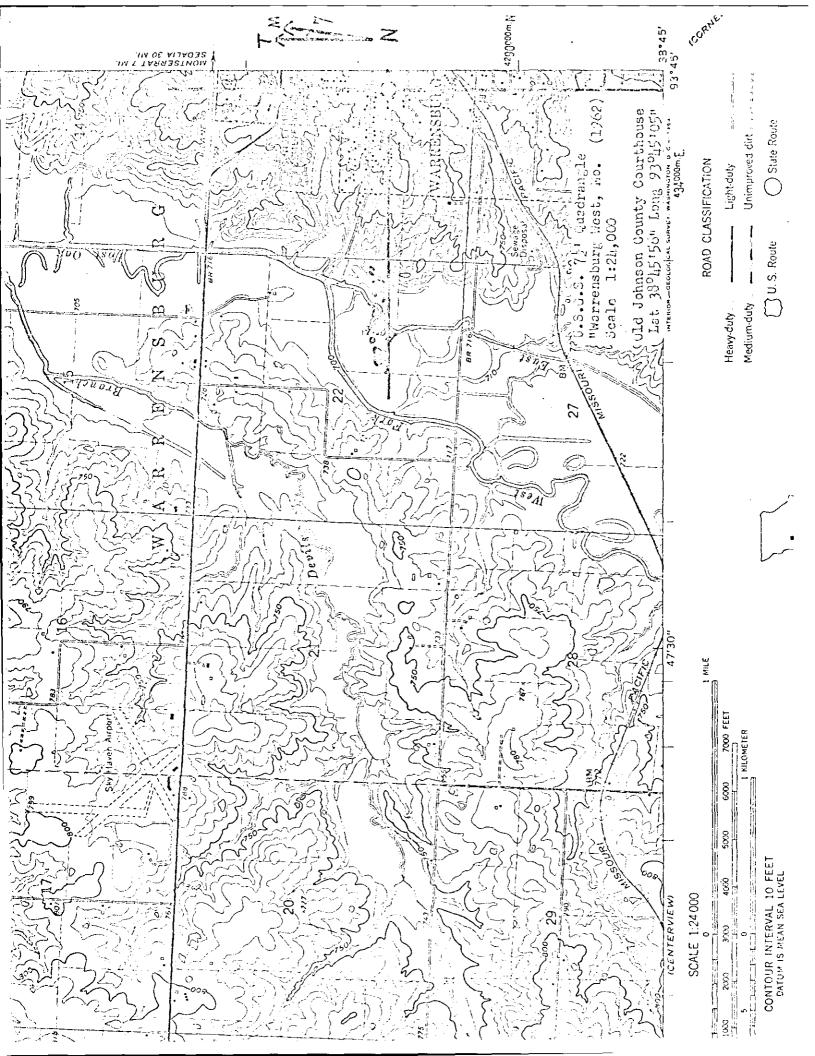
OLD JOHNSON COUNTY COURTHOUSE

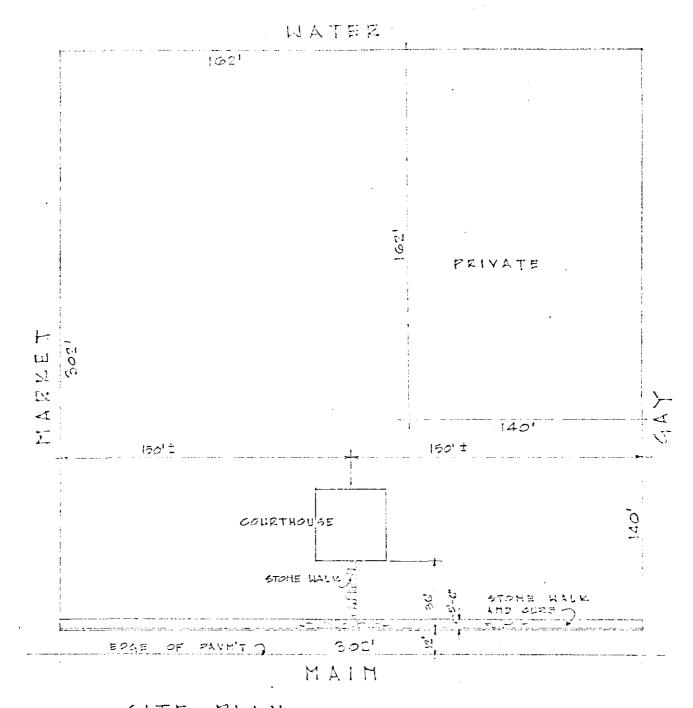
- 3. "Historic Sites in Johnson County," The Bulletin of Johnson County Historical Society, Vol. IV, No. 1, April, 1968.
- 4. Stubbs, Roy M. "Historical Sketch of Johnson County's Old Courthouse." Warrensburg, Mo.: Johnson County Historical Society, 1957. (Mimeographed.) Article based on the Minute Book(s) of the Johnson County Court, A-G, 1835-1871, and the Warrensburg Herald, 1865-1866.

9.	MAJOR	BIBLIOGRAPHICAL	REFERENCES

- 1. Chaney, Walter L. "The True Story of 'Old Drum,'" Missouri Historical Review, 19:313-324, January, 1925.)
- 2. Coombs, Kenneth E., A.I.A. Architectural Consultant Field Report, received June, 1959, contracted by the Missouri State Park Board and filed at its central office, P.O. Box 176, 1204 Jefferson Building, Jefferson City, Missouri 65101.

					fîerson				•		170, 12	:04 JeI:	rerson	
1	6F00		1 "tr. 1 mm"			77.5				<u> </u>	 		. 4 W + 154 A	
iv.	•		AND LO		DE COORDII	4ATE	SERTY	0	_	TITUDE	AND LONG E CENTER LESS THA	POINT OF	APROP	
-	ORNER	L.A	TITUDE		LONG	ITUD		R		ATITUDE			ONGITUD	E
F	~		linutes Sec	onds							Seconds		Minutes	
	NW	•	•		0	,	,				56 •	93 •		05 "
- 1	NE	0	•	•	٥	•	- 1							
- 1	SE	٥	•	•	۰	•	-							
-	SW	0	DEACS =		0	, , , , , ,	*		<u> </u>			<u> </u>		
					INATED PR		<u> </u>		s than		OUNTY PO	UNDARIE	<u> </u>	
-	LIST ALI	. STATES	AND COU	NTIES	FOR PROPI	ERTI	CODE	-	PPING STA		OCH I C BC			CODE
1	rialE:							1	JUNIT					
5	TATE:						CODE		EOUNTY:		-/			CODE
1	STATE:						CODE	1	COUNTY:					COCE
	STATE:						CODE	†,	COUNTY:					CODE
hi	FORX	PREPAR	ED BY	N. C.				١.	(1.17) yana (3.17)					3225
		D TITLE:			<u></u>	_نانم	<u> </u>		<u> </u>	تتنت كيانيهنين		oka er <u>o era era era era</u> .		
			Charla	Α.	Piggott	. Re	esearc	'n	Histori	ian				
Ī	ORGAN! Z				tate Pa							DATE	-	
٩	TREET		State		orical			₫_	<u>Planni</u>	ng Off	ice	Janu	ary 27	, 1970
			P.O. E	ox_J	76, 120	∔ Je	effers	on	Build:	ing				
ſ	ITY OR					_			STATE			CODE		
			Jeffer					Missouri 65101				24		
12.	STATE	LIAISON	OFFICE	RC	RTIFICAT	ION		NATIONAL REGISTER VERIFICATION					<u>N</u>	
	As the designated State Liaison Officer for the National Historic Preservation Act of 1966 (Public Law 89-665), I hereby nominate this property for inclusion in the National Register and certify that it has been evaluated according to the criteria and procedures set forth by the National Park Service. The recommended level of significance of this nomination is: National State X Local					I hereby certify that this property is included in the National Register. Chief, Office of Archeology and Historic Preservation								
	NameJoseph Jaeger, Jr.							Date					····	
					eger, Jr uri Stat		ank							
	Boar	d, and	l Misso	ouri	State L	iai:	son				er of The P			
	Date								Date					

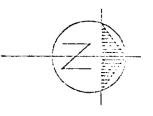




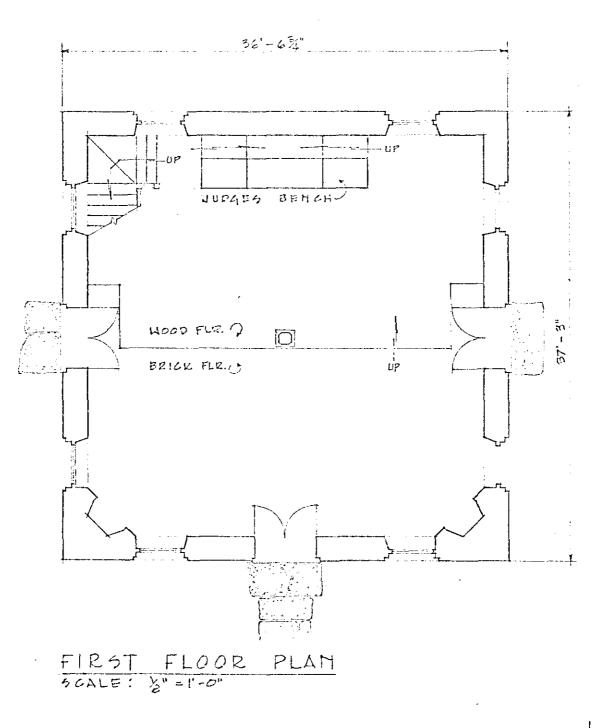
SCALE 1" = 50'

Prepared by Kenneth E. Coombs Architectural Consultant Missouri State Park Board

June, 1969



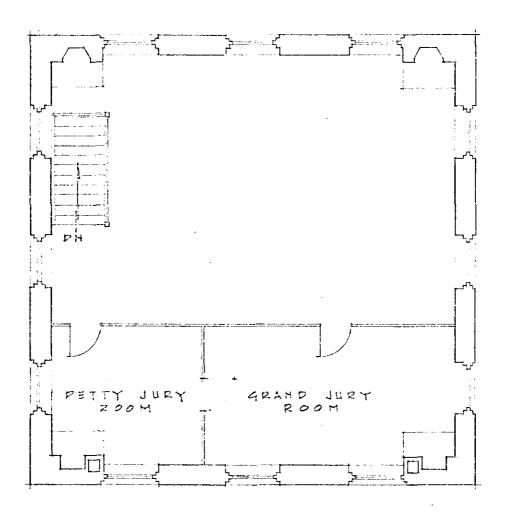
のしつ JOHMそのH SOUMTT S2日RTHOU今日



Prepared by Kenneth E. Coombs Architectural Consultant Missouri State Park Board

June, 1969

OLD JOHNSON COUNTY COURTHOUSE



SECOND FLOOR PLAN

SCALE: 18"=1'.0"

Prepared by Kenneth E. Coombs Architectural Consultant Missouri State Park Board

June, 1969



OLD CONTROLS CONTROLS

1Form 19-301 (July 1969) UNITED STATES DEPARTMENT OF THE INTERIOR NATIONAL PARK SERVICE STATE Missouri COUNTY NATIONAL REGISTER OF HISTORIC PLACES Johnson PROPERTY MAP FORM FOR NPS USE ONLY ENTRY NUMBER DATE (Type all entries - attach to or enclose with map) S 1 LENAME COMMON: Wid Johnson County Courthouse \circ AND/OR HISTORIC: Johnson County Courthouse 2. LOCATION STREET AND NUMBER: U Uld Fublic Square \supset CITY OR TOWN: ピ warrensburg STATE: COUNTY: CODE CODE 24 Missouri 50093 Johnson 101 3. MAP REFERENCE Z SOURCE: Kenneth E. Coombs, Architectural Consultant, Missouri State fark SCALE: 1" = 50!ш Board <u>Jur.e, 196</u>9 DATE: 4. REQUIREMENTS TO BE INCLUDED ON ALL MAPS 1. Property broundaries where required. 2. North arrow. 3. Latitude and longitude reference.

UNITED STATES DEPARTMENT OF THE INTERIOR NATIONAL PARK SERVICE STATE ¹Form 10-301 (July 1969) Missouri COUNTY NATIONAL REGISTER OF HISTORIC PLACES Johnson PROPERTY MAP FORM FOR NPS USE ONLY ENTRY NUMBER DATE (Type all entries - attach to or enclose with map) \boldsymbol{z} T. NAME Old Johnson County Courthouse 0 COMMON: Johnson County Courshouse AND/CR HISTORICE 2. LOCATION STREET AND NUMBER: Old Public Square \supset CITY OR TOWN: Warrensburg STATE: COUNTY: CODE CODE Missouri 60093 Johnson 3. MAP REFERENCE z SOURCE: 7½' quadrangle Warrensburg East ₹.S.G.S. SCALE: 1:24,000 w DATE: 1.962 w 4. PEQUIREMENTS TO BE INCLUDED ON ALL MAPS 1. Property broundaries where required. 2. North arrow. 3. Latitude and longitude reference.

	Form 10-301 (Dec. 1968)	UNITED STATES DEPARTMENT O NATIONAL PARK SER NATIONAL REGISTER OF HI PROPERTY MAP I	STATE ALSOURI COUNTY JOHNSON FOR NPS USE ONLY							
S		(Type all entries - attach to or	map)	ENTRY NUMBER	DATE					
z	I. NAVE									
0	соммои:	<u> Úld Johnson County Courth</u>	วแระ							
-		istoric: Johnson County Cour								
 	2. LOCATION									
O	STREET A	ND NUM BER:	-							
		Old Public Square								
⋍	CITY OR 1	OWN:								
œ		Warrensburg								
} —	STATE:		CODE	COUNTY:		CODE				
S		Missouri 64093	1 24	Johnson	1	+ 101				
Z	3. MAP REFE	RENCE								
	SOURCE:			_						
		Kenneth E. Coombs, Archit	<u>ectural Co</u>	<u>msultant, Misa</u>						
ш	SCALE: 1/6" = 1-0" Board									
U.I										
S	4. REQUITE	<u>ئىڭ ئارنىڭ ئىدائىتىڭ ئىدىن ئىدىن ئىدىن ئىدىن ئىدىن ئىدىن ئىدىن ئارنىڭ ئالىكى ئارنىڭ ئالىدىن ئالىدىن ئالىدىن ئ</u>								
	i i	LUDED ON ALL MAPS								
	į.	operty broundaries where required.								
		rth arrow.								
	3. Lo	titude and longitude reference.								

Form 10-301 (Dec. 1968)	UNITED STATES DEPARTMENT OF THE INTERIOR NATIONAL PARK SERVICE			STATE Prissouri			
	MATICALA DECICTED AS INCTAT	21 C E 1		COUNTY	 		
	NATIONAL REGISTER OF HISTORIC PLACES			Johnson			
	PROPERTY MAP FORM		FOR NPS USE ONLY				
(Type all entries - attach to or enclose with map)			map)	ENTRY NUMBER	DATE		
SMAN .T							
COMMON:	old Johnson County Courthouse	 		فسير والشاقي والمستويد فلاستهاد والمستويد المستويد المستويد المستويد			
	storic Johnson County Courthous		,,- ,,,,				
2 LOCATIO							
STREET AND NUMBER:							
	Old Fublic Source						
	Old Fublic Schare				,		
CITY OR 1	Old Fublic Square				_ 		
CITY OR T					,		
CITY OR T	OWN:	CODE	COUNTY:		CODE		
CITY OR T	OWN:	cope 2/1	COUNTY: Johnson	n			
CITY OR T	own: Warrensburg Missouri OLOF3		_	n	CODE		
STATE:	own: Warrensburg Missouri OLOF3		_	n			
STATE: 3. MAP REFE	own: Warrensburg Missouri OUOF3 RENCE	2/4	Johnson		101		
STATE: 3. MAP REFE	own: Warrensburg Missouri OLOF3	2/4	Johnson		101		
STATE: 3. MAP REFE SOURCE:	own: Warrensburg Missouri oh073 ERENCE Kenneth E. Coombs, Architectu	2/4	Johnson	souri State Parl	101		
STATE: 3. MAP REFE SOURCE:	Town: Warrensburg Missouri O4073 ERENCE Kenneth E. Coombs, Architectur 1/o" = 1'-0" Jung, 1969	2/4	Johnson	souri State Parl	101		
STATE: STATE: STATE: SOURCE: SCALE: DATE: 4. REQUIREA	Town: Warrensburg Missouri O4073 ERENCE Kenneth E. Coombs, Architectur 1/o" = 1'-0" Jung, 1969	2/4	Johnson	souri State Parl	101		
STATE: STATE: SOURCE: SCALE: DATE: 4. REQUIREA	Town: Warrensburg Missouri OhO93 RENCE Kenneth E. Coombs, Architectur 1/o" = 1'-0" Jung, 1969 KENTS	2/4	Johnson	souri State Parl	101		
STATE: STATE: SOURCE: SCALE: DATE: 4. REQUIREA TO BE INC. 1. Pr	warrensburg Missouri OhOF3 RENCE Kenneth E. Coombs, Architectur 1/o" = 1'-0" Jung, 1969 JENTS ELUDED ON ALL MAPS	2/4	Johnson	souri State Parl	101		

فالمناف والمراكب والمناف المناف والمناف والمناف والمناف والمناف والمناف والمناف والمنافع والمن

Form 10-301 STATE UNITED STATES DEPARTMENT OF THE INTERIOR NATIONAL PARK SERVICE (July 1969) Missouri COUNTY NATIONAL REGISTER OF HISTORIC PLACES Johnson PROPERTY MAP FORM FOR NPS USE ONLY ENTRY NUMBER DATE (Type all entries - attach to or enclose with map) S L. NAME Z COMMON: Uld Johnson County Courthouse O AND/OR HISTORIC: Johnson County Courthouse 2. LOCATION STREET AND NUMBER: Q Old Public Square \Rightarrow CITY OR TOWN: 丝 warrensburg COUNTY: CODE CODE Missouri 5L093 24 Johnson 101 3. MAP REFERENCE Z SOURCE: Konneth E. Coombs, architectural Consultant, Missouri State Park SCALE: 1" = 501 ш DATE: *Jure*, 1969 IJ 4. REQUIREMENTS TO BE INCLUDED ON ALL MAPS 1. Property broundaries where required. 2. North arrow. 3. Latitude and longitude reference.

	Form 10-301 _ (Júlý 1 <u>9</u> 89)	UNITED STATES DEPARTMENT OF THE INTE							
		TIONAL REGISTER OF HISTORIC PLACES		Johnson					
	- ,	PROPERTY MAP FORM		FOR NPS USE ONLY					
ر د	(T	ype all entries - attach to or enclose wa	th map)	ENTRY NUMBER	PATE				
・・・・・・・・・・・・・・・・・・・・・・・・・・・・・・・・・・・・・・・	- I. NAME								
0	COMMON:	_ Old Johnson County Courtho	use						
-	CR HISTOR	A Constant Johnson County Courthouse							
i—	2. L OCHTION								
Ö	STREET AND NU	STREET AND NUMBER:							
	·	Uld Fublic Square							
CITY OR TOWN:									
				warrensburg					
ĸ		warrensburg	***						
F	STATE:	Cou	<u> </u>	:					
		Missouri 60093 21		Johnson	10)				
! —	3. MAP REFERENCE	Missouri 60033 21		Johnson					
ام ح		Missouri 60093 21		Johnson					
ام ح	3. MAP REFERENCE	Missouri 60033 21		Johnson					
N N N	3. MAP REFERENCE:	Missouri 64093 21 U.S.G.S. $7\frac{1}{2}$ ' quadrangle		Johnson					
E S N	3. MAP REFERENCE:	coo Missouri 64033 21 U.S.G.S. 7½' quadrangle 1:24,000 1962	Warrensb	Johnson					
N N N	3. MAP REFERENCE: SOURCE: DATE:		Warrensb	Johnson					
E S N	SCALE: DATE: 4. PEQUIREMENTS TO BE INCLUDE		Warrensb	Johnson					
E S N	SCALE: DATE: 4. PEQUIREMENTS TO BE INCLUDE	Missouri 64073 21 U.S.G.S. 7½' quadrangle 1:24,000 1962 Don all maps brounderies where required.	Warrensb	Johnson					

•

	m 10-301 c. 1968)	UNITED STATES DEPARTM NATIONAL PAR		EINTERIC)R	STATE		
(-,	NATIONAL PARK SERVICE			<u> </u>	Missouri		
	1	IATIONAL REGISTER O	REGISTER OF HISTORIC PLACES			COUNTY	_	
7	- ppontprv iiio top			ı			Johnson	
	PROPERTY MAP FORM					FOR NPS USE ONLY		
	(Type all entries - attach to or end			se with	map)	ENTRY NUMBER	DATE	
1.	NAME						 -	
	COMMON: U	d Johnson County Co.	urthouse	:				
		one: Johnson County (·	
2.	LOCATION:							
المنتشد	STREET AND	NUM BER:						
	- 75°	ld Public Scuare						
	CITY OR TO							
	W	arrensburg						
	STATE:			CODE	COUNTY:		CODE	
	P.	issouri 64093	ļ	24	John	son	101	
3.	MAP REFER	EXCE					*	
	SOURCE:							
	K	enneth E. Coombs, Ar	chitectu	iral Co	nsultant, r	issouri State Far	k	
		$\sqrt{c_n} = T_1 - c_n$				Воя		
	DATE: U	mo, 1909						
4.	REQUIREME	VIS					St. P. Nadya	
	TO BE INCL	JOED ON ALL MAPS						
	1. Prop	erty broundaries where require	d.					
	1. Prop 2. Nort	•	·d.					

	Form 10-301 (Dec. 1968)	The second secon				state rissouri			
	•	NATIONAL REGISTER OF	COUNTY						
		PROPERTY MAP FORM (Type all entries - attach to or enclose with map)				Johnson FOR NPS USE ONLY			
S	or the second					DATE			
Z.	II. NANE								
0		common: Old Johnson County Courthouse AND/OR HISTORIC: Johnson County Courthouse							
C	2 LOCATION STREET AND NUMBER: Old_rublic_Square								
S. D	CITY OR TOWN: Warrensburg								
ST	STATE: -	issouri ob093	SIT CODE	Johnson	1	101			
z	Source: Kenneth E. Coombs, Architectural Consultant, Missouri State Park								
m m	scale: 1/6" = 1'-0" Board pare: Jung. 1969								
S	TO BE INC 1. Pro 2. Nor	4. REQUIREMENTS TO BE INCLUDED ON ALL MAPS 1. Property broundaries where required. 2. North arrow. 3. Latitude and longitude reference.							

JOHNSON COUNTY COURTHOUSE (OLD JOHNSON COUNTY COURTHOUSE)

COUNTY: Johnson

Old Public Square, Warrensburg, Mo. 64093 LOCATION:

Johnson County Historical Society, Inc. c/o Dr. A. L. Stevenson, President 200 S. College Ave., Warrensburg, Mo. 64093 OWNER: ADDRESS:

DATE APPROVED BY A.C.:

DATE SENT TO JEFF. CITY: 03-06-70

DATE SENT TO D.C.: 04-01-70

DATE OF REC. IN D.C.:

DATE PLACED ON NATIONAL REGISTER: 06-15-70

04-20-75 Kenneth E. Coombs - AC member DATE AWARDED CERTIFICATE (AND PRESENTOR):

DATE FILE REVIEWED:

花棒

The Old Johnson County Courthouse, under design and construction 1838-41, has primary significance as one of the few surviving second quarter, 19th century, Federal style courthouses in Missouri. This significance is greatly enhanced by the fact that a high proportion of the original material is extant and the building is being restored. The courthouse has further significance as the scene of the somewhat unusual trial of Burden vs. Hornsby which occurred in 1869-70.


Name of Site: Old Johnson County Courthouse
Site Number

Photographer: Coomba


Date of Photo: 6-17-69

View of Photo:


Neg. Size 35-mm




Name of site: Old Johnson County Courthouse
Site Number
Photographer: Coomho
Date of Photo: 6-17-69
View of Photo:
Neg. Size 35 mm




Name of Site: Old Johnson County Courthouse
Site Number
Photographer: Coomba
Date of Photo: 6-17-69
View of Photo:
Neg. Size 35mm



From the Old Johnson Country Courthouse
Site of their: 6-17-69
View of Photo:
Neg. Size 35 mm



Frame of Site: Old Johnson County Courthouse
Site Number
Photographer: Coombe
Date of Photo: 6-17-69
View of Photo:
Neg. Size 35 mm



Name of Site: Old Johnson Country Courthouse


Site Number

Photographer: Coombs


Date of Photo: 6-17-69

View of Photo:

Neg. Size 35 mm



Name of Site: Old Johnson County Courthouse
Site Number
Photographer: Coomles
Date of Photo: 6-17-69
View of Photo:
Neg. Size 35 mm



Name of Site: Old Johnson County Courthouse


Site Number

Photographer: Copied from Johnson County Historical Society

Bate of Photo: Current literature, copied Nov. 1969

View of Photo: SE > NW

Neg. Size 35 mm Copon neg.



The Old Courthouse Johnson County 1838

EXTRA

The Mosth Doron.

2 ter heing partily

restorand success 1969

Old Coenthouse

Warrenshing. Ple

Lee Hancock photo Oct 20,196;

cecued 3/20/10 from Jahnson Co

Hissan: Co, Warrensburg

1838-1841



